
The Geomagnetic Field Observation

Mariko Teramoto

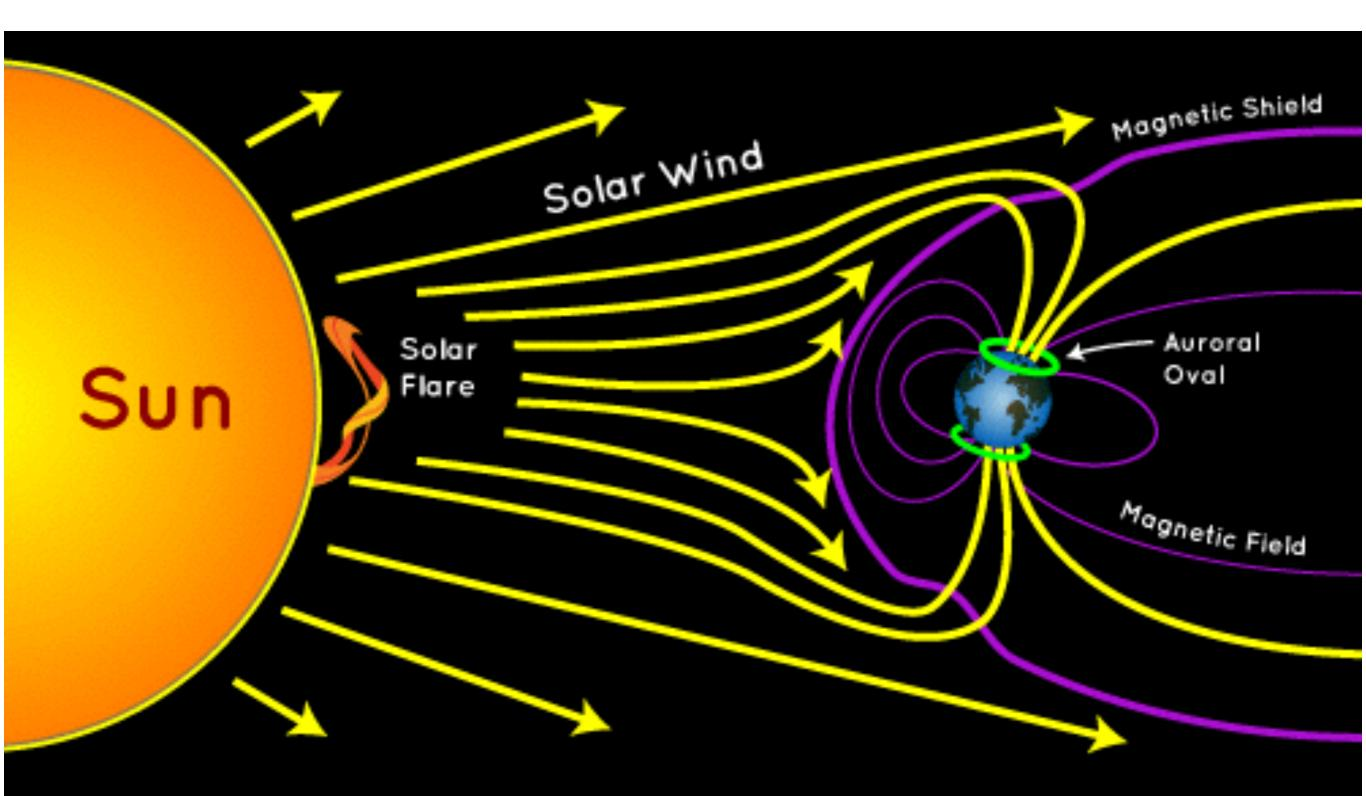








Solar wind+ Geomagnetic field+ plasma in space + = aurora!




Role of geomagnetic field observations

- Geodynamo, paleomagnetism and archeomagnetism, magnetotellurics
- Aeronomy
- Magnetosphere, magnetic forms, and space whether

The greatest magnetic storm in recorded history

- The greatest magnetic storm in recorded history occurred on September 1859. The storms referred to as Carrington Event (Carrington, 1860)
- In retrospect, this great storm is caused by a major coronal mass ejection (CME).
- Aurora were seen around the world, as far south as the Caribbean. In Japan, aurora were observed even in Wakayama.


The sunspot in Carrington Event



What happen in the magnetic field?

The disaster caused by geomagnetic storm:

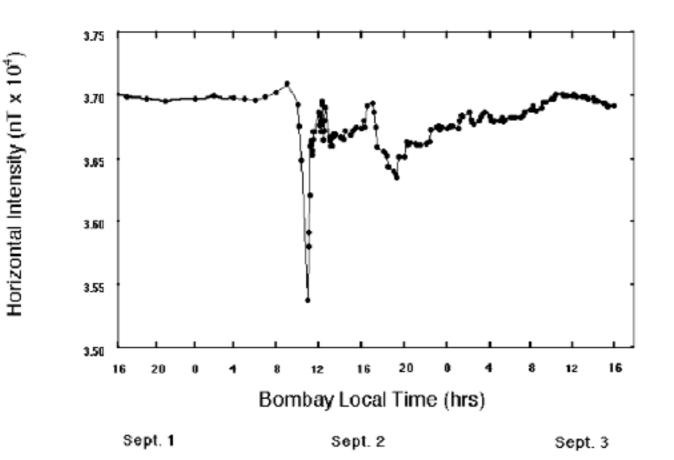
Québec power outage

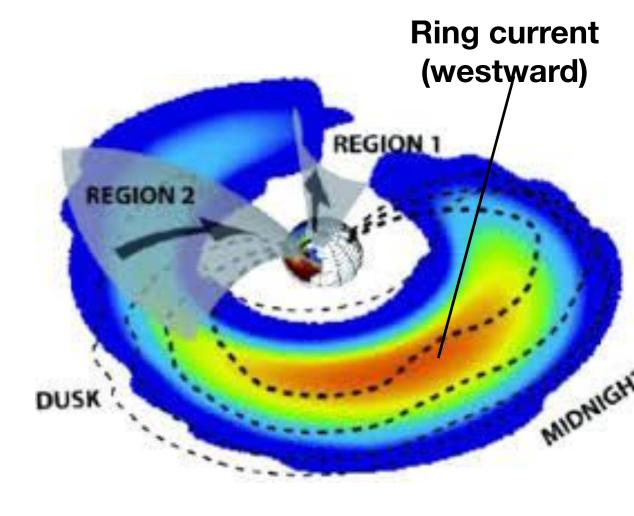


The geomagnetic storm

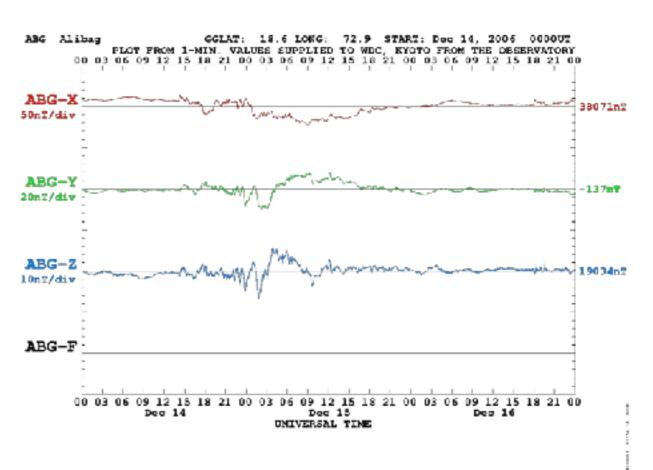
- During geomagnetic storm, the night side geomagnetic field at mid- and lowlatitude decrease due to the ring current.
- In Carington event, the geomagnetic field at low latitude (Bombay) incredibly decrease.

1859 Bombay Magnetic Storm





[Brandt et al., 2008]



Magnetic field Observation Ground or Satellite?

| | Ground | Satellite |
|--------------|---|---|
| Advantage | Easy to maintain Cheaper than satellite magnetometer Continuous observation | In-situ observation in the ionosphere or the magnetosphere Collaborative measurements with particle instruments in |
| Disadvantage | Difficult to separate the source into effects in the ionosphere and the magnetosphere Affected by the human activity | Maintenance is difficult after launch Takes ages to develop |

HEND ABK SOON ARK SOON

THEMIS GEO network



Global network of magnetic observation

Now, the geomagnetic data in the world are available.

Kushu University



Structure of the fluxgate magnetometer GPS antenna

MAG-03TB
TIERRA TECNICA





Data logger
DCA500BA
TIERRA TECNICA

Things to pay attention to setup the fluxgate magnetometer on the ground

- Check no artificial objects around the sensor.
- Find the best do-it-yourself store.
- Protect the cables and connectors against animals and human beings.
- Consider the power-supply and data transfer systems.

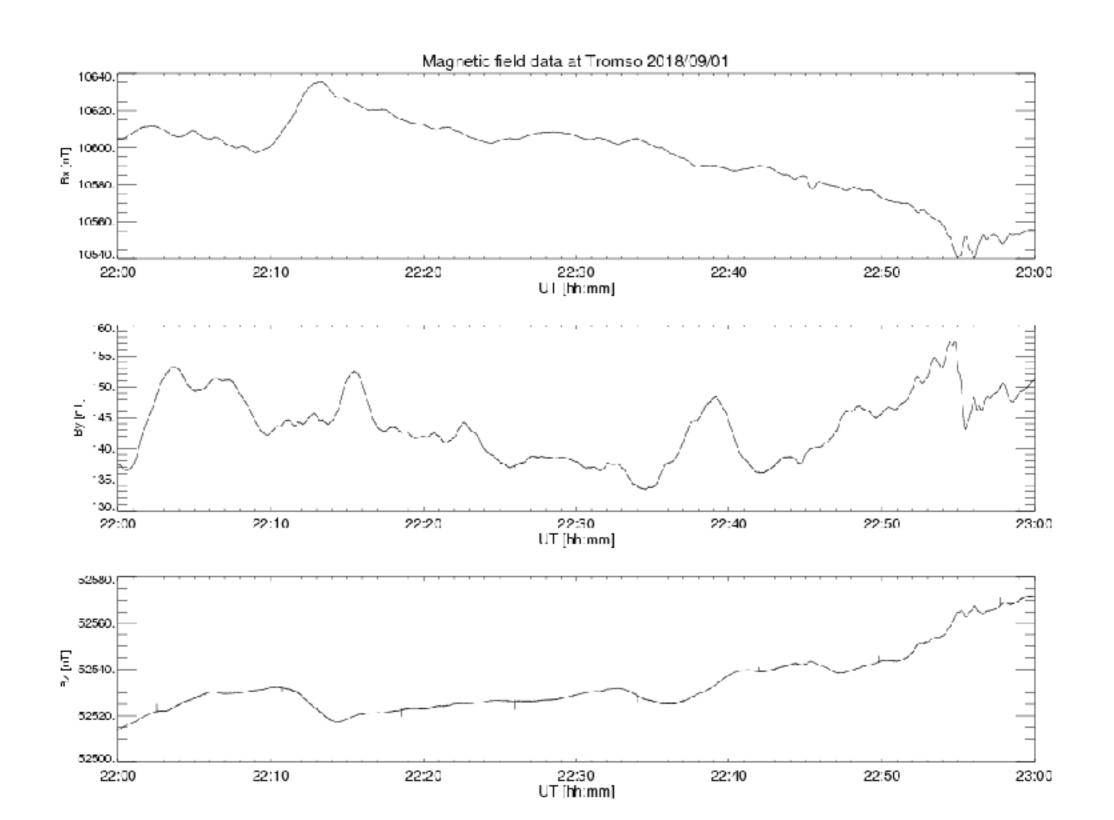








The geomagnetic field data



Satellite observation



- Suptnik 3, launched in May 1958, the fist spacecraft carrying a magnetometer.
- Following the Russian achievement, the NASA series satellite POGO and OGO 2,4,6 satellite carried out global magnetometers of scalar field from October 1965 thorough June 1971.

Japanese satellite for International Solar-Terrestrial Physics




Akebono satellite

Launched on the 22nd of Feb., 1989
Perigee:275 km, Apogee 10,500 km Inclination: 75 degrees
Scientific Instruments: magnetometer, electric field detector,
low energy ion detector, suprathermal ion spectrometer,
thermal electron detector, VLF wave detector, HF wave
detector, topside sounder, visible and UV auroral imager, and
radiation monitor.



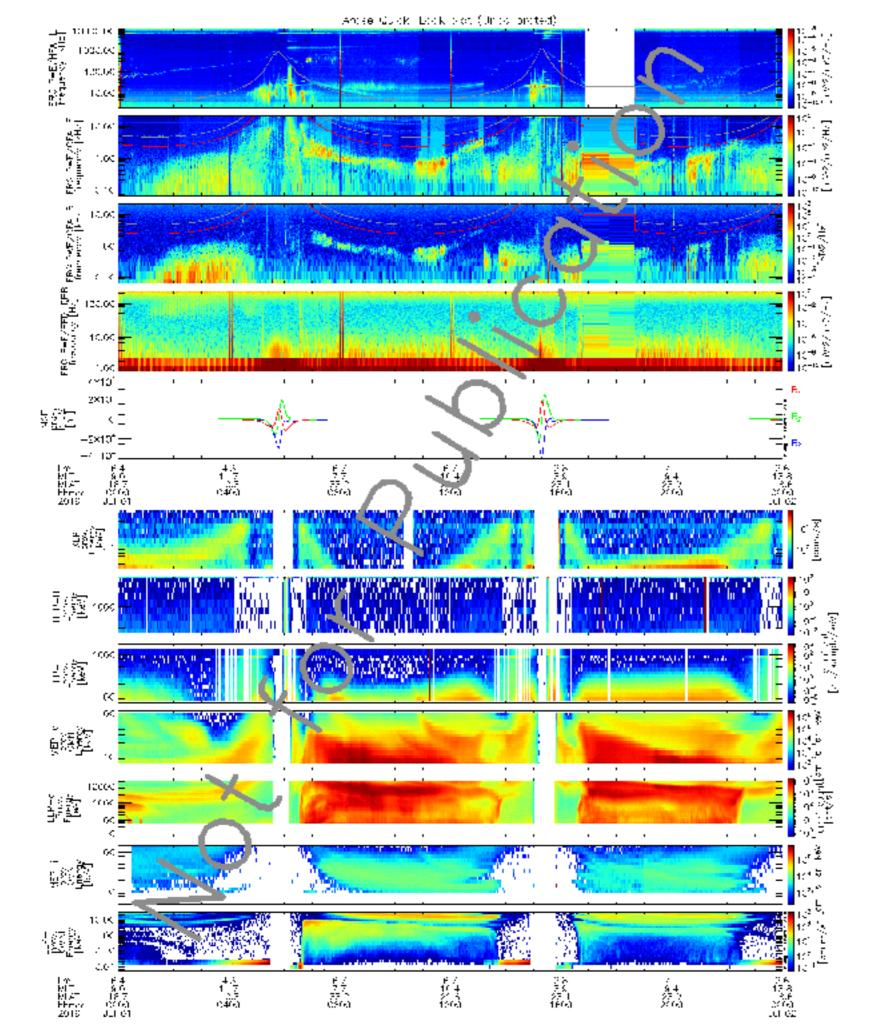
Things to pay attention to setup the fluxgate magnetometer onboard the satellite for scientific purpose

- Consider instrument structure for noise reduction
- Do severe calibration and alignment tests for high-accuracy data
- Get attitude data with high accuracy.



Arase satellite

Launched on the 20th of Dec., 2016
Perigee:440 km, Apogee 32,000 km
Inclination: 31 degrees
Scientific Instruments: Magnetic field
experiment,Plasma Wave
Experiment,Software-type wave particle
interaction analyzer,Low-energy particle
experiments - electron analyzer,Lowenergy particle experiments - ion mass
analyzer,Medium-energy particle
experiments - electron
analyzer,Medium-energy particle
experiments - ion mass analyzer,Highenergy electron experiments,Extremely
high-energy electron experiments



Arase satellite can observe plasma and magnetic field

Summary

- The geomagnetic field data are globally observed in space and on the ground for space weather.
- Ground observation sites of the geomagnetic field easily were maintained.
- Satellite can detect magnetic field data and plasma data via in-situ observations to study plasma physics in space.
- The setup of ground stations and calibration of the fluxgate magnetometer of satellite are required with higher accuracies.